Detailed Streetscape Analysis

Proposed Single House

No. 50 Barlee Strete, MOUNT LAWLEY








• No. 1/602-610 Beaufort Street MOUNT LAWLEY – Six Storey Mixed Use Development (left)

• No. 50 Barlee Street, MOUNT LAWLEY – Vacant Subject Site (right)



No. 69 Barlee Street MOUNT LAWLEY – Former Salvation Army Citadel (left)
 No. 596 Beaufort Street MOUNT LAWLEY – Car Park (right)






- No. 50 Barlee Street, MOUNT LAWLEY Vacant Subject Site (left)
 No. 3 Roy Street, MOUNT LAWLEY Vacant Site (right)





• Nos. 67, 65 and 63 Barlee Street, MOUNT LAWLEY (right to left)





• Nos. 65, 63 and 57 Barlee Street, MOUNT LAWLEY (right to left)





• No. 2 Roy Street, MOUNT LAWLEY – Corner of Roy and Barlee Streets





• Nos. 57, 55, 53 and 45 Barlee Street, MOUNT LAWLEY (right to left)





• Nos. 45 and 39 Barlee Street, MOUNT LAWLEY (right to left)



• Nos. 30, 34, 38 and 42 Barlee Street, MOUNT LAWLEY (left to right)






• Nos. 31, 27 and 25 Barlee Street, MOUNT LAWLEY (right to left)





• Nos. 17, 15, 13 and 9 Barlee Street, MOUNT LAWLEY (right to left)



• Nos. 16 and 12 Barlee Street, MOUNT LAWLEY (left to right)





• Nos. 3 and 1 Barlee Street, MOUNT LAWLEY (right to left)